Flatrock River

Flood Impacts (see also Appendix E-6)

- River crossings at County Road 900 North, County Road 550 North, County Road 400 North, Indianapolis Road, and US 31 are closed due to flooding. The crossing at 800 North is open.
- Flood waters over-top Flatrock Drive in the Noblitt Falls Neighborhood (Area 18) resulting in severe flooding of numerous structures, Flatrock Drive over-topping begins with Flatrock River gage at approximately 19 feet (per USGS preliminary inundation mapping).
- Washington Street neighborhoods (Area 17) experience severe flooding, possibly affecting up to 200 structures. Washington, Franklin, and other neighborhood streets are closed due to flooding.
- Indianapolis Road area (Area 16) experiences severe flooding, including loss of access to 20 structures, and severe flooding of 25 structures. Flooding in this area could extend as far north as the Princeton Park neighborhood, which may experience some street flooding.
- Brown, Lindsey, and 11th street area (Area 14) experiences street flooding. This flooding could affect structures in the area including Fire Station 1 and the Cummins Corporate Office Building (where flood water could infiltrate the loading dock area).
- Long Road area (Area 22) experiences severe street flooding and the flooding of some structures.
- Commerce Park area (Area 21) experiences street flooding and potentially the minor flooding of some structures.

Travel:

other streams).

downtown Columbus

Other Notes:

• Flooding closes Riverside Drive south (Area 19) and north (Area 45) segments, with access potentially limited to some structures along the north segment.

Notify INDOT of US 31 closure.

Streets north of downtown Columbus.

levels of all lagoon facing homes.

Consider prohibition of all non-emergency/non-essential travel. Vehicle

Prepare alternative routes to address closure of Washington and Franklin

The extent of the threat to human life at Noblitt Falls (Area 18) should be

thoroughly assessed. Floodwater will quickly inundate at least the lower

• Mill Race Park is flooded.

Response Considerations*

Priority 1:

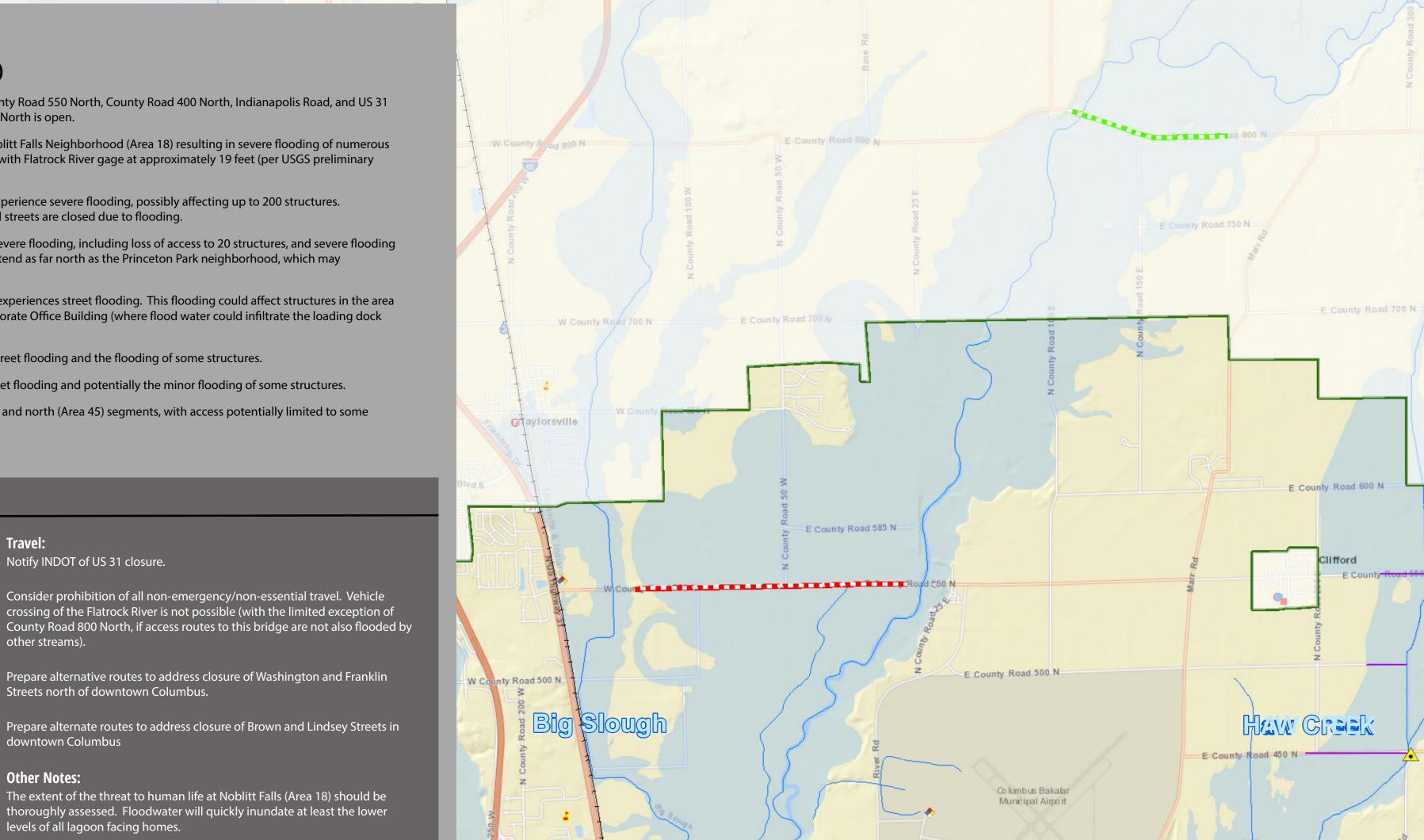
Noblitt Falls (Area 18) Lawton Avenue and other Washington Street neighborhoods (Area 17) Indianapolis Road area (Area 16) Long Road (Area 22)

Priority 2:

Brown, Lindsey, and 11th Street area (Area 14) Commerce Park (Area 21)

Priority 3: and 45)

Riverside Drive neighborhoods (Areas 19



Haw Creek

Flood Impacts (see also Appendix E-7)

- Severe flooding occurs in the Iowa and Bernice Street neighborhood (Area 33). Severe street flooding and minor to severe flooding of approximately 170 homes is likely. The adjacent portions of Central Avenue, 10th Street, and 8th Street are likely closed due to flooding.
- Severe flooding occurs in the Cummins Tech Center/ Pleasant Grove area (Area 32). Cummins Tech Center is floodwall protected but severe flooding is likely in the adjacent neighborhood. The Cummins Child Care Center building itself may experience minor flooding.
- Eastbrook Shopping Center (Area 38) is flooded, including the parking area and shopping center building.
- Everroad Park West (Area 38) is flooded, including severe street flooding and the potential for minor flooding of numerous neighborhood homes. US 31 is closed in this area by flooding obstructing all access to the neighborhood.
- Everroad Park East (Area 37) experiences flooding, including minor to severe flooding of homes. The businesses along 25th Street in this area are also flooded.
- Candlelight Village (Area 41) experiences extensive street flooding with minor to severe flooding of homes.
- Northbrook (Area 41) experiences widespread street flooding and minor flooding of homes.
- Windsor Place and Hillcrest neighborhoods (Area 40) experience widespread street flooding and an additional 60 homes experiencing minor flooding. Access may only be available through the Greenbriar neighborhood to the east.
- 17th Street and Keller Neighborhood (Area 34) experiences street flooding and minor flooding of some homes.
- Mariah Foods and the Reo Street area (Area 30) experiences flooding that affects both the Mariah facility and neighborhood homes (about 30 affected structures, total).
- Midway Street area (Area 36) experiences flooding of area streets. Severe flooding of 10 structures, and minor flooding of an additional 20 structures occurs. The nursing home and Montessori school in this area will likely experience flooding.
- Sycamore Bend and Arrowood neighborhoods (Area 42) experience street flooding, with flooding of structures in Arrowood and at the Willowood Apartments likely.
- Access to Griffin Industries is cut-off and severe flooding of the facility itself will occur.
- The Cummins Engine Plant/ 2nd Street area (Area 31) is flooded. The Cummins facility itself is protected by floodwalls, but the parking lot will flood. Central Avenue, 2nd Street, and 3rd are closed due to flooding. Business in the 2nd and 3rd Street area experience flooding.
- Stream crossings at State Street, 7th Street, 8th/10th Street, 25th Street, US 31, Rocky Ford Road, Marr Road, and County Road 450 North are closed due to flooding. Cross-town travel is only available via 17th Street. 25th Street may be water-covered, but passable.
- Columbus Regional Hospital (Area 35) is floodwall protected, but parking areas outside of the floodwall may experience flooding and access to the facility my become an issue.

Response Considerations*

Everroad Park West (Area 38

Priority 1:	Travel:
Cummins Child Care Center and Pleasant Grove area homes (Area 32)	Haw Creek stream crossings will be limited to 17th Street- all other crossings will be closed or limited due to flooding. This will result in
lowa/Bernice Street neighborhood (Area 33)	significant travel and emergency response issues. Consider restricting
Griffin Industries (Area 46)	travel to emergency personnel only.

Driftwood River

Flood Impacts (see also Appendix E-4)

- I-65/ SR 46 interchange is closed, SR 46 is closed between I-65 and Downtown Columbus. The Lowell Road bridge is closed due to flooding. West side of Columbus (Tipton Lakes, Woodside, etc.) is likely effectively cut off from the rest of the City due to White River flooding of Jonesville Road and other southern access routes.
- Front Door East/ Jonathan Moore Pike area (Area 10) is severely impacted by both street flooding and at least minor flooding of area businesses. Flooding may reach as far south as the Charwood Corporate Suites facility.
- Front Door West/ Westhill area (Area 11) is severely impacted primarily by street flooding and at least minor flooding of area businesses. Southwest Bartholomew Water Company offices on Carlos Folger Road may also experience flooding.

Travel:

- Tellman Camp Road area (Area 15) is severely flooded.
- Mill Race Park is flooded.

Response Considerations*

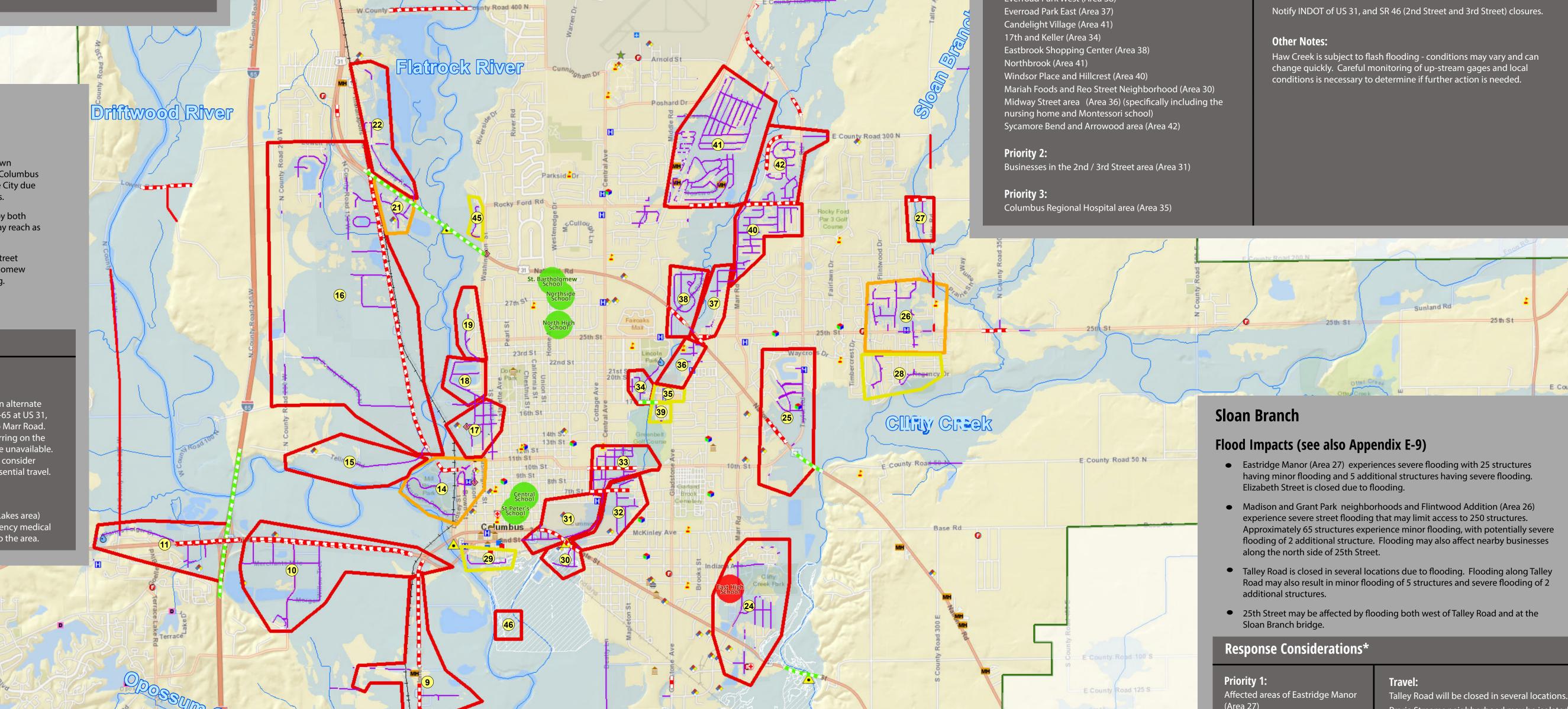
Priority 1: Hotels and other businesses at I-65/SR 46 Interchange (Areas 10 and Tellman Camp area (Area

Notify INDOT of expected SR 46 flooding. Announce and prepare for heavy traffic on alternate cross-town travel routes; I-65 at SR 58 to I-65 at US 31, US 31/National Road and CR 800 North to Marr Road. However, if 500 year flooding is also occurring on the Flatrock River alternate routes may also be unavailable In the event of community-wide flooding consider prohibition of all non-emergency/non-essential travel.

Other Notes:

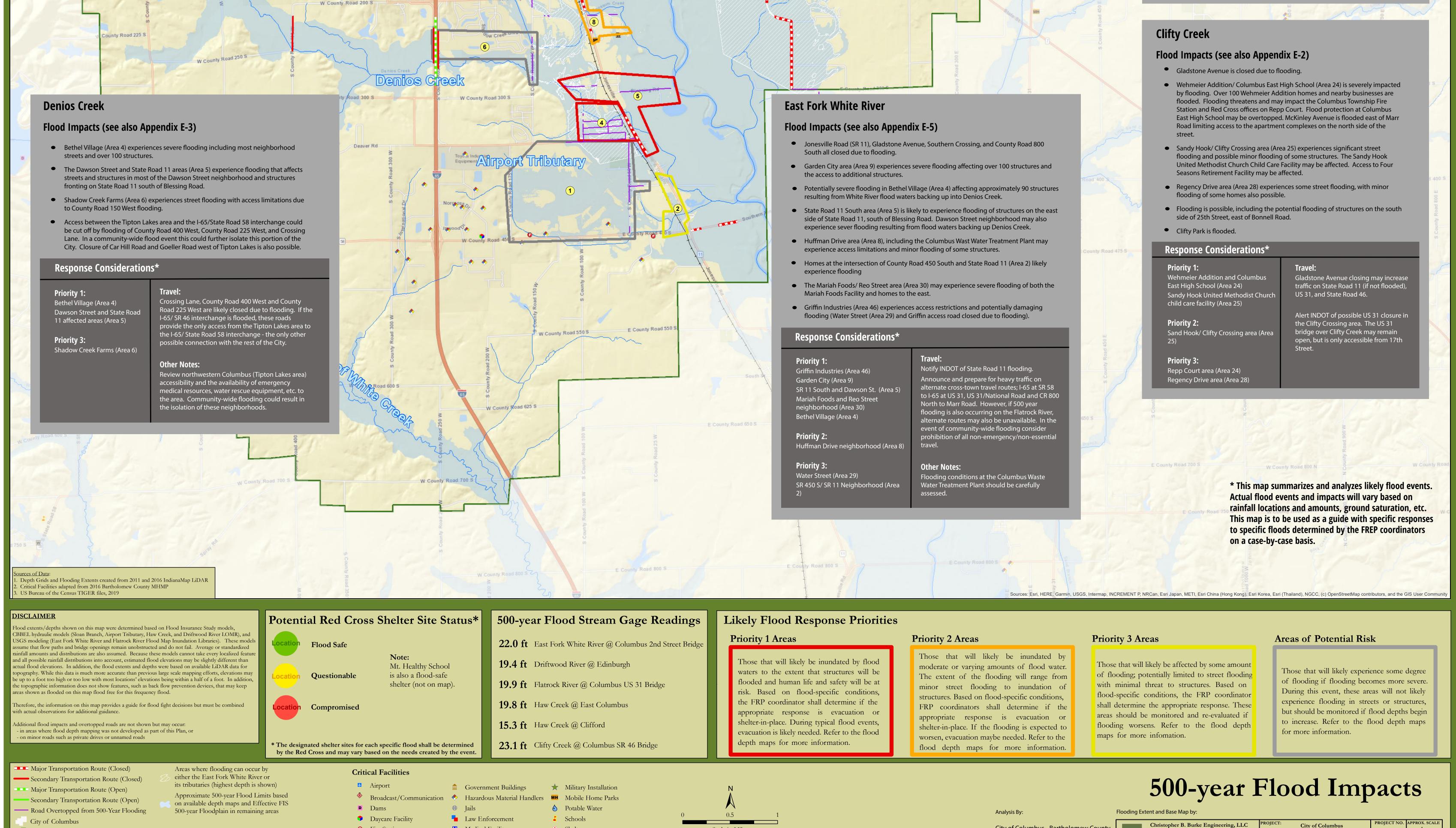
Garr Hill Rd

Review northwestern Columbus (Tipton Lakes area) accessibility and the availability of emergency medical resources, water rescue equipment, etc. to the area.



- streets and over 100 structures.
- streets and structures in most of the Dawson Street neighborhood and structures fronting on State Road 11 south of Blessing Road.
- to County Road 150 West flooding.
- Lane. In a community-wide flood event this could further isolate this portion of the City. Closure of Car Hill Road and Goeller Road west of Tipton Lakes is also possible.

Priority 3:



East Fork

White River



Talley Road homes

Priority 2:

Prarie Streams neighborhood may be isolated.

E County Road

Madison and Grant Park neighborhoods and Flintwood Addition area (Area 26)

25th Street is likely closed. An alternate route from Talley Road to the area west of the flooding may be available through the McCullough's Run neighborhood.

addition and Columbus chool (Area 24) c United Methodist Church cility (Area 25)	Travel: Gladstone Avenue closing may increase traffic on State Road 11 (if not flooded), US 31, and State Road 46.
Clifty Crossing area (Area	Alert INDOT of possible US 31 closure in the Clifty Crossing area. The US 31 bridge over Clifty Creek may remain open, but is only accessible from 17th Street.
area (Area 24)	

City of Columbus

Flood Response Evacuation Plan

Areas Impacted by the 0.2% Annual Chance

(500-year) Flood

as shown

E: 11/2020

19-0132

Planning Jurisdiction USGS Stream Gages 16 Neighborhood Reference Number • Used for Forecasting and Depth of Flooding Purposes • Used for Forecasting Purposes

H Medical Facility

• Shelters

Wastewater Treatment Plants

G Fire Station

City of Columbus - Bartholomew County Scale in Miles PNC Center, Suite 1368 South **Planning Department** 115 West Washington Street Indianapolis, Indiana 46204 (t) 317.266.8000 (f) 317.632.3306